

A Ride Over Israel **Strategic Information Kit**

Produced by MSIS



Route

Tel Aviv

West Samaria

Hadera

Misgav Am

Misgav Am

Mount Hermon

Avital (Golan Hights)

Avital (Golan Hights)

Tiberias (Sea of Galilee)

Tripoint

Afula

Beit She'an

KASOTC

KASOTC

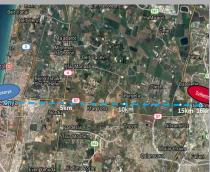
Tel Aviv



Contents



East Samaria



Narrow Waist Creating Security Depth



Lebanese Border LH & UNIFIL



Mount Hermon



Syrian Border and Golan Heights **ITN & ISIL & UNDOF**



Sea of Galilee



Tripoint

Contents



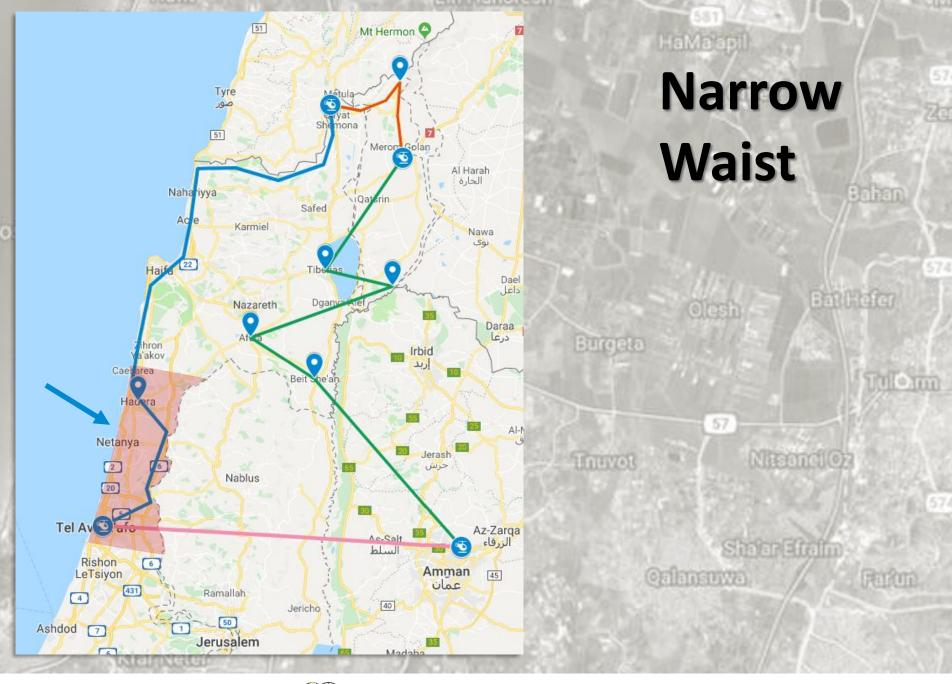


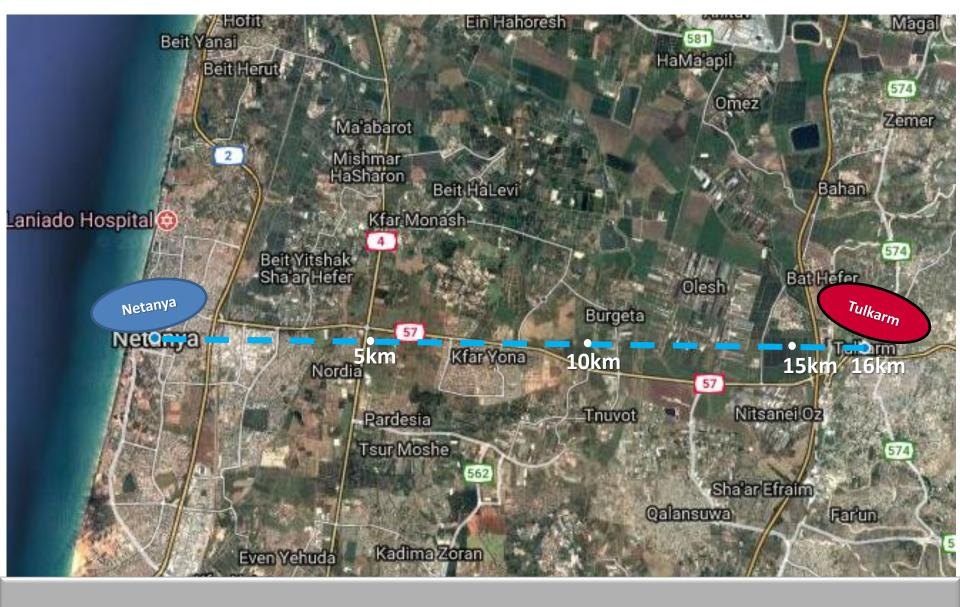


Beit She'an

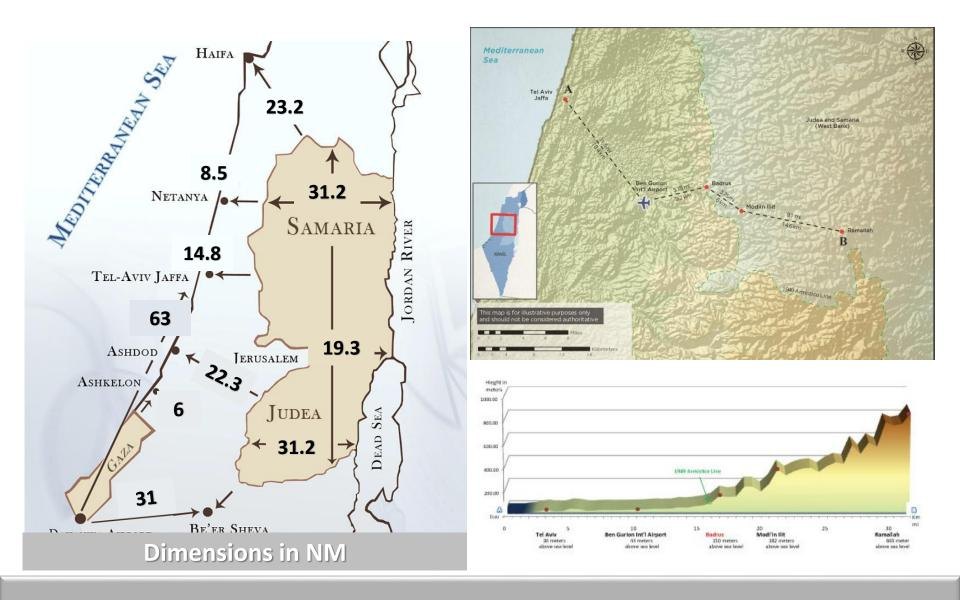


Jordan Valley Border of Peace

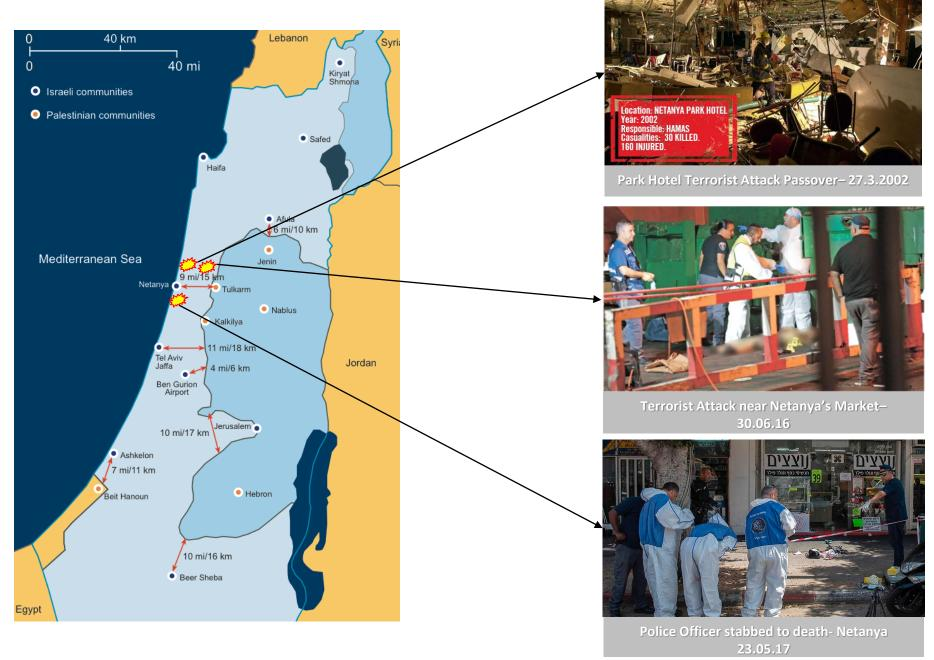


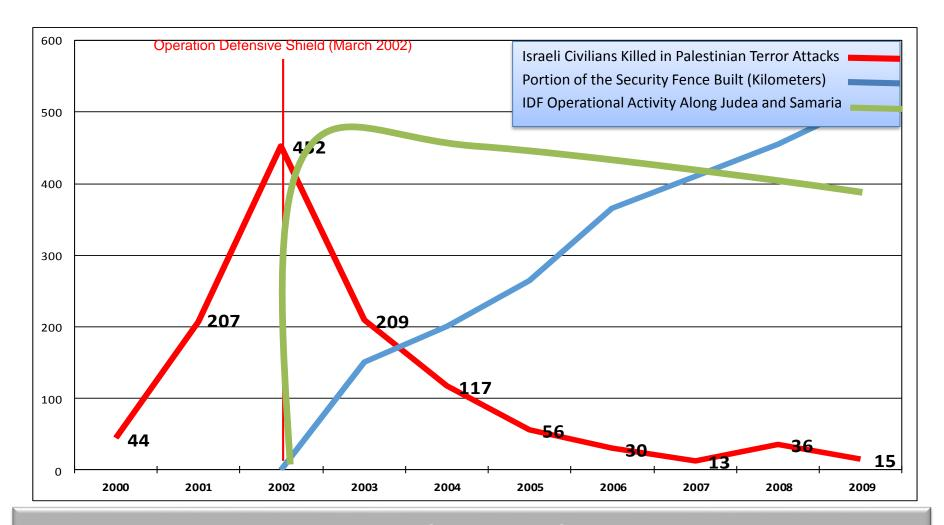


Narrow Waist: Lack of Strategic Depth



Narrow Waist Topography Map



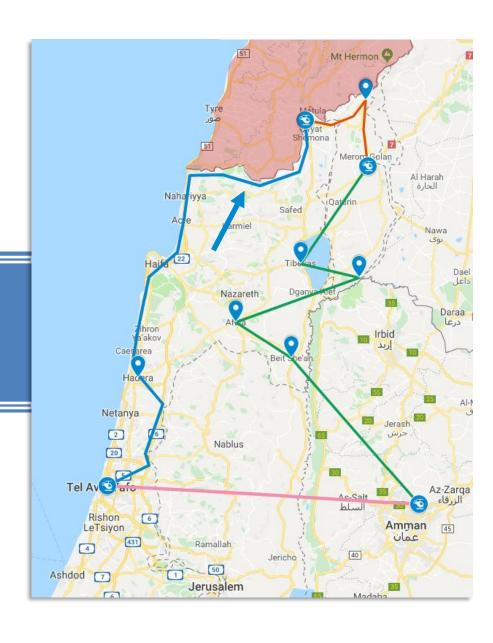


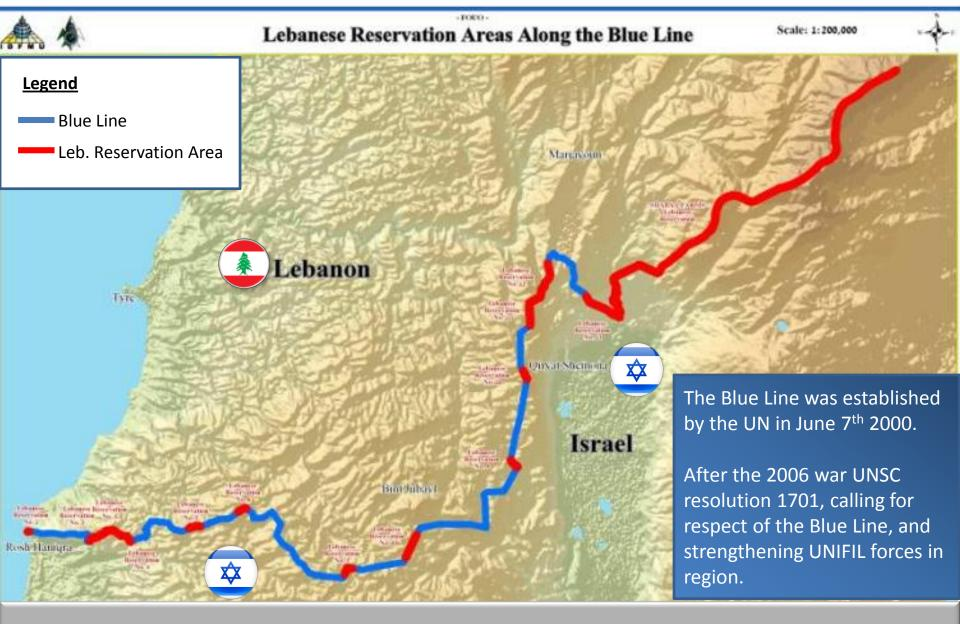
Security Barrier: Enables Secure and Stable Life



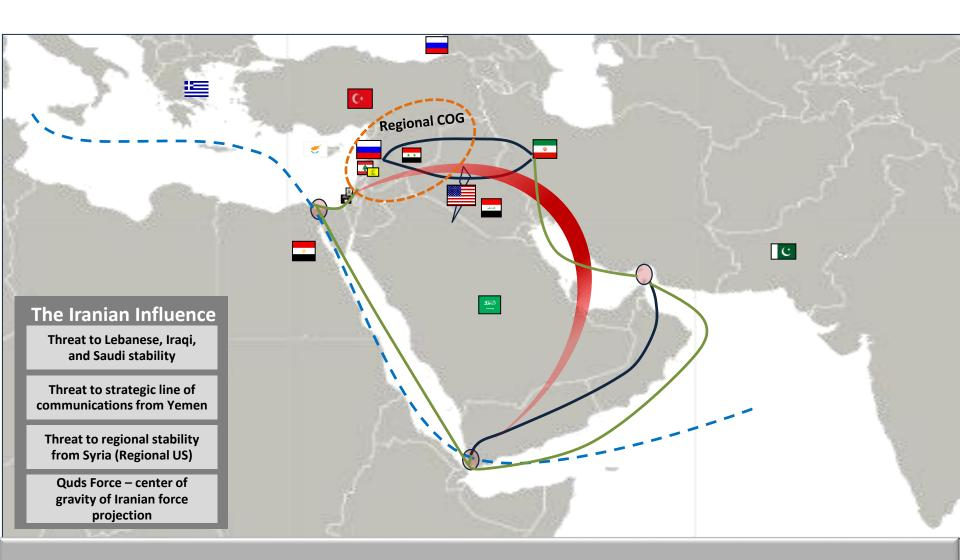
Creating Strategic Depth Early Warning and Reaction Time

Lebanese Front







Blue Line



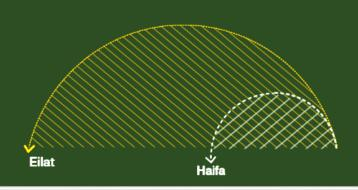
Iranian Regional Power Projection







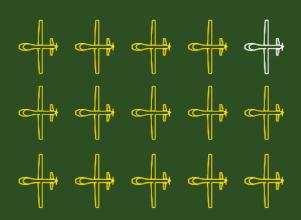
More than 400 kilometers (to Eilat)



LH Military Capability

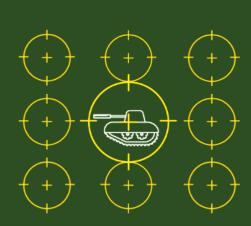
Drones

Hundreds of drones



Anti-tank missiles

Thousands



Surface-to-sea missiles

Advanced Yakhont missiles



Anti-aircraft systems

SA-22 missiles




LH Military Capability



LH Intelligence Gathering along Blue Line (BL)



Lebanese Hezbollah Military Capability: **Precision Strike**




LH Acquisition of Precision Guided Missiles (PGM)



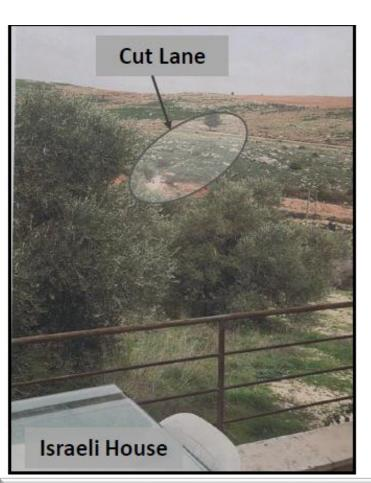
LH Improved Ground Assault Capabilities

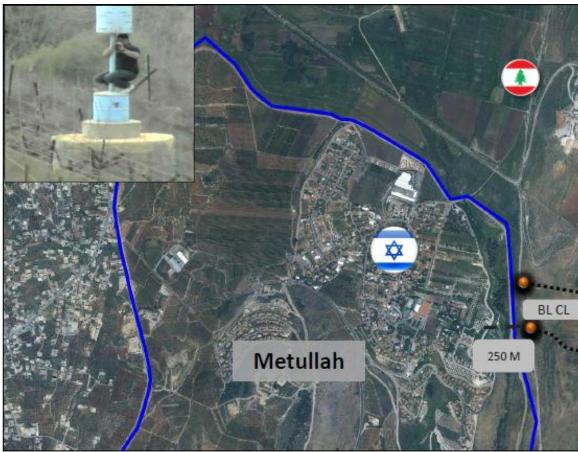


LH Threat – Ground Assault into Israel

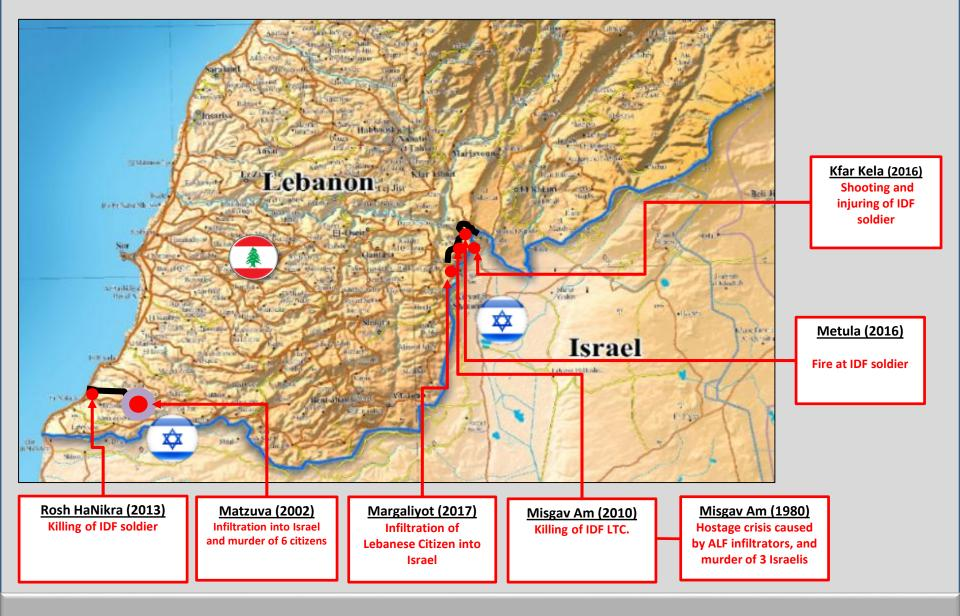


"Green Without Borders" **Civilian Cover for LH Activities**





Blue Line Marking (Cut Lanes): LH Potential threat to Israeli civilians



Attacks Along BL (2002-2016)



UNIFIL – Potential for Facilitating Understanding






UNIFIL's Contributing Countries



Israel Defensive Engineering in Response to LH Threats Against Israeli Civilians

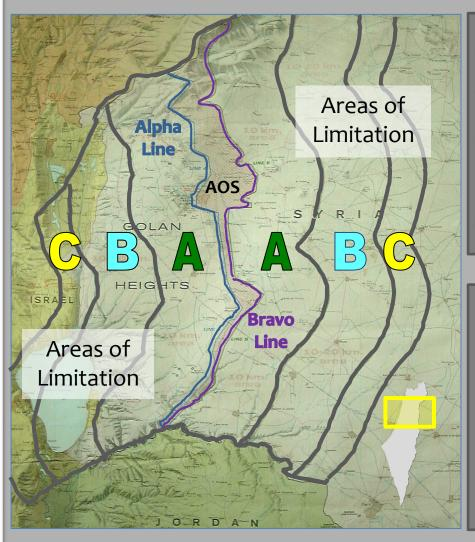


Mount Hermon

Syrian Front



Golan - Area of Separation (AOS)



UNDOF Mandate

The United Nations Disengagement Observer Force (UNDOF) was established by UNSCR 350 (31.05.74). The forces mandate is renewed every six months.

Area of Separation

The 'Area of Separation' in Syrian territory is to remain demilitarized. The Syrian army is to remain east of the Bravo Line.

The IDF is to remain west of the Alpha Line.

UNDOF Facts and Figures

In Syria since June 1974

Deployed number of personnel as of February 2018

(Civilian data as of August 2017, UN Volunteer data as of January 2018)



1,110 Total personnel



127 Civilians



933 Contingent Troops



50 Staff Officers

Contributing Countries:



India



Netherlands



Ghana



Fiji



Bhutan



Ireland



Nepal



Czech Republic



Syria - UNDOF



Reopening of Quneitra Crossing





Iranian Presence in Syria



Russian Presence in Syria











Northern Arena De-Confliction Hotline



ISIS Presence in Southern Syria



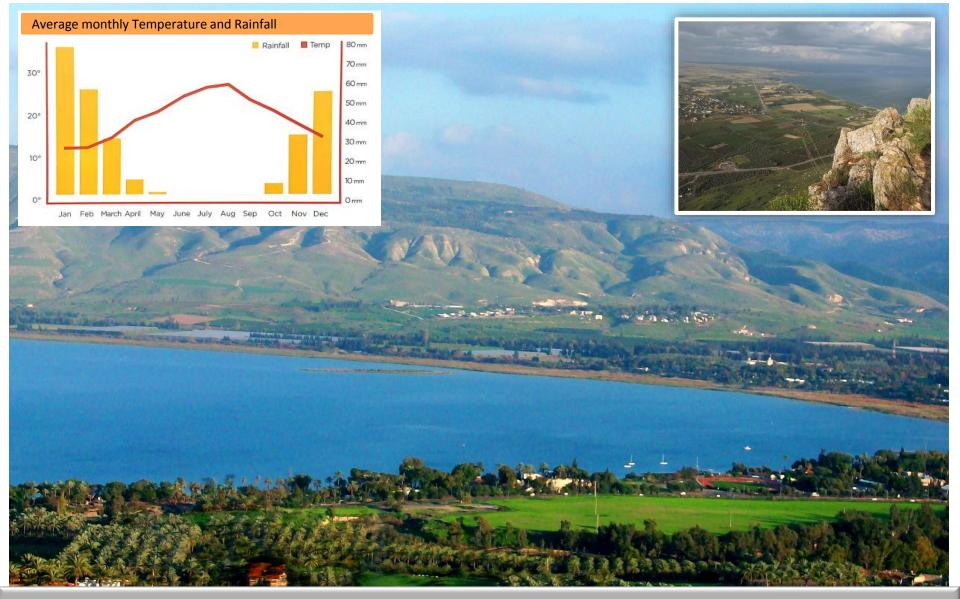
Operation "Good Neighbor"



Maj. Effi, IDF Liaison Officer in the Golan with Conan O'Brian (August 31st 2017)



Tiberias




Sea of Galilee



Tripoint



Afula



Beit She'an



Collective Border Security (Eastern Depth)